18 Pukekiwiriki Place WAREHOUSE + OFFICE

TIGHBROOK

Goodman

WarehouseOfficeCanopyCar parks
on gradeAvailability
(or earlier by negotiation)4,746 sqm2,581 sqm507 sqm150June 2026







18 Pukekiwiriki Place

High quality warehouse space, situated in Highbrook Business Park near the Highbrook Crossing amenities. Including cafés, restaurants, gym and accommodation.

9.5m stud height warehouse

Excellent signage opportunities

Drive around yard

Full office fitout and lift

Neighbouring Highbrook Parklands



STRATEGIC LOGATION

Auckland Airport

Highbrook Drive

Located in East Tāmaki, just off the Southern Motorway, Highbrook Business Park is easily accessible from any direction. Its clearly marked road system makes navigation within the park simple. Highbrook Drive boasts a high profile with over 30,000 commuters every day. Highbrook Crossing, the hub of Highbrook, offers ample car parking, bus stops, cafés, restaurants, a gym, and childcare facilities.

18 Pukekiwiriki Place

Business Parade Nor

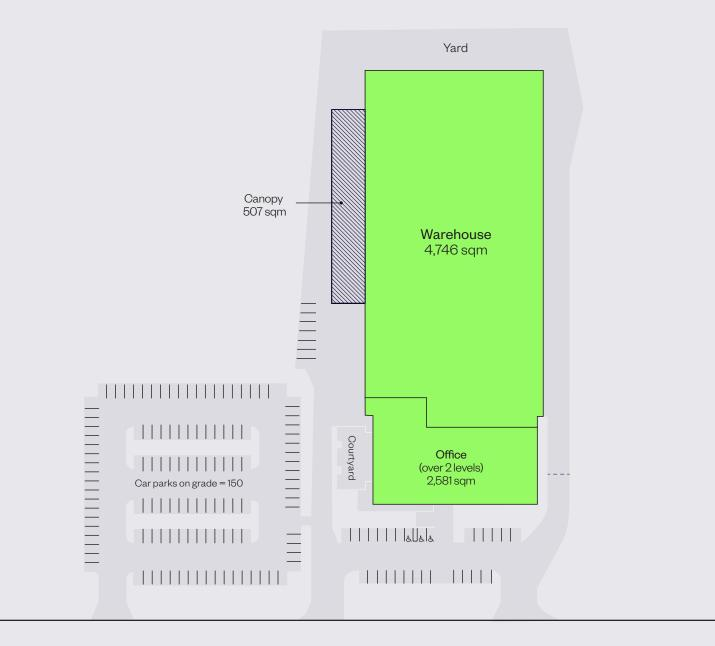
Pukekiwiriki Place

SITE PLAN

4,746 sqm
2,581 sqm
507 sqm
150

Address

18 Pukekiwiriki Place, East Tāmaki, Auckland



Pukekiwiriki Place

KEY INFRASTRUCTURE HIGHBROOK BUSINESS PARK

MÂNGERE

WIRI INLAND PORT

AUCKLAND

TAKANINI

SH20



MT WELLINGTON



भि

50

GREENLANE

ONEHUNGA

SH1

METRO

OTARA

PORT

1km to SH1

AUCKLAND

IIGHBROOK BUSINESS PARK

PORTS OF

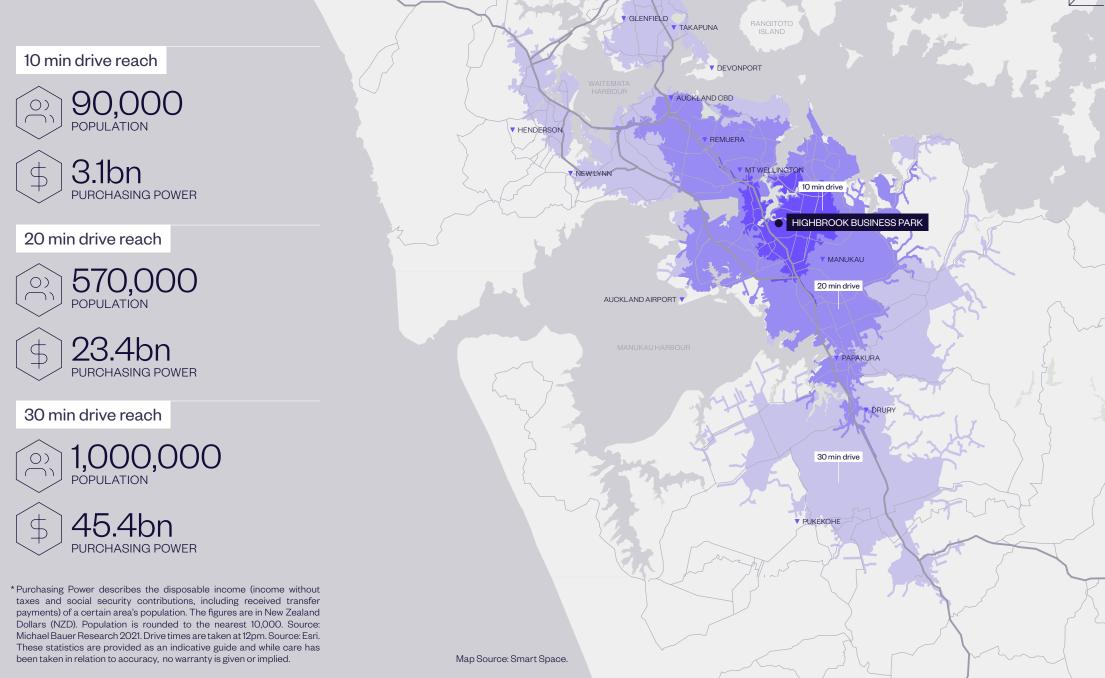
5km to Botany Town Centre

16km to Airport



HIGHBROOK BUSINESS PARK DRIVE TIME REACH

Data taken from 60 Highbrook Drive as at 27 March 2025.



ALBANY

HGHBROOK BUSINESS PARK



A world class business park. Over 140 businesses and 6,000 people.



HIGHBROOK PUBLIC TRANSPORT

The convenient location is well serviced by bus and train.

Buses

There are several bus stops close to and from Highbrook Drive:

- + **031** Māngere Town Centre, Papatoetoe Hunters Corner, Otara, Botany.
- + **070** Ellerslie, Newmarket, Botany, Pakuranga, Panmure, City.
- + **351** Botany, Highbrook, Ōtāhuhu Town Centre, Ōtāhuhu Station. (Monday to Friday only)
- + **352** Panmure, Highbrook, East Tāmaki, Manukau.
- + **353** Manukau, Preston Rd, Springs Rd, Harris Rd, Botany Town Centre.

Trains

The Eastern and Southern line trains are available at Ōtāhuhu train station, located 2 km away from Highbrook Business Park. Only a 30 minute ride on bus line **351**.





HIGHBROOK BUSINESS PARK LOCAL AMENITIES

Highbrook Crossing — a focal point for a growing community.

Banks & professional services

- + Kiwibank Business Banking
- + Wynyard Wood Lawyers & Notaries
- + RSM Accountants
- + Colliers
- + Barfoot & Thompson
- + Public Trust
- + Te Pūkenga EarnLearn
- + BSM Group Architects
- + BNZ Partners
- + BDO Auckland
- + Forsyth Barr Investment Advisors
- + Professional Building Consultants

+ Co\working Highbrook

Accommodation

+ Quest Highbrook Serviced Apartments — providing 120 rooms

Fitness

+ Jetts 24-hour Fitness

Highbrook Parklands

Beautiful parklands with 8 km cycle, running, walking track and stunning coastal views over the Tāmaki River.

Childcare

+ Active Explorers' Childcare

Cafés and restaurants

- + Subway
- + Hollywood Bakery Espresso
- + Kagura Sushi Donburi Bánh Mì
- + Namaste Indian Restaurant & Bar
- + Olea Café & Eatery
- + Tuck Shop

Convenience retail

- + Z Service Station
- + Smile Superette Lotto

Car parking

- Highbrook Crossing has
 90 minutes free parking pay by plate car parks and temporary short term parks
- + A multi-level car park providing 343 spaces

EV Charging

- + Two ChargeNet fast chargers are located in the 90min free car park on Tūhana Lane.
- Between the 2 chargers there are 3x CCS and 1x CHAdeMO cables, so 4 EVs could charge at one time.
- + There is plenty of space for larger vans or small trucks too.

Medical

Highbrook Medical Hub provides doctors, pharmacy, clinical psychologists, dentists and physiotherapists.

They also have a mobile consult van with a clinical team that can come to your office and perform health checks with your team. Very handy for everyone at Highbrook to visit.



HIGHBROOK WALKING & BIKING TRACKS





Ngahere: Native plantings and rest area

Dogs must be on-leash and are not permitted in foreshore areas.

Highbrook North Shared Path Starts at 55 Waiouru Road

Enjoy great views across to Maungarei (Mt Wellington) and Maungakiekie (One Tree Hill). There are plenty of spots (including seating areas) along the way to catch your breath and admire the view.



Highbrook South Shared Path Starts at 12 Pukekiwiriki Place

Easily manageable on foot or bike, perfect for a peaceful spot of lunchtime exercise. Extend your ride or walk by joining up with the Highbrook Path on the other side of Highbrook Drive.


5 km Return 60 Minutes 30 Minutes by bike

Highbrook loop

Start anywhere on the loop or start and finish at the cafés at Highbrook Crossing, 60 Highbrook Drive.

8 km of the loop path is on the parklands and 2 km along the street footpaths.

10 km Loop 120 Minutes 60 Minutes by bike



ENQUIRE NOW

Robyn Barfoot Portfolio Manager M. 021 428 446 Robyn.Barfoot@goodman.com

Thomas Papesch Asset Manager M.021 033 4267 Thomas.Papesch@goodman.com


Goodman Property Level 2, KPMG Centre 18 Viaduct Harbour Avenue Auckland 1010 PO Box 90940 Victoria Street West, Auckland T. 0800 375 6060

VIEW THIS PROPERTY ONLINE



Goodman is proudly Toitū carbonzero certified. The accreditation is internationally recognised, giving customers and stakeholders confidence that the business is measuring, reducing, and offsetting its carbon emissions.

 \rightarrow



any decisions about the information referred to in this document. Images contained in this document have been used to enable the customer to visualise the property and surrounding amenities only, and are not intended to definitively represent the final product.