HIGHBROOK BUSINESS PARK

## 38E HIGHBROOK DRIVE WAREHOUSE+OFFICE



Warehouse

742 sqm

Office (over two levels)

Mezzanine

81 sqm

Canopy

57 sqm

Car parks





Goodman







300m from Highbrook Crossing amenities including serviced apartments, gym, hospitality offerings and professional services.

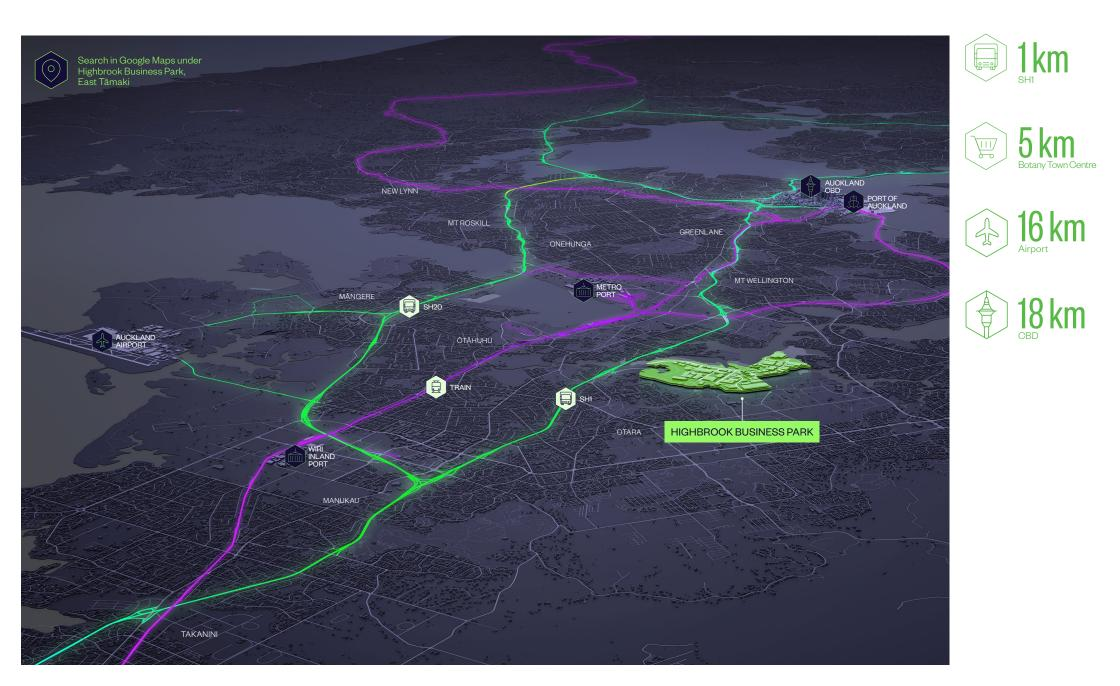
#### Excellent profile


Existing fitout

Easy access to State Highway 1

## KEY INFRASTRUCTURE

HIGHBROOK BUSINESS PARK





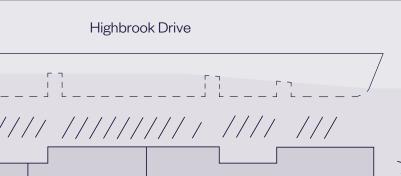
**Highbrook Business Park** is located in East Tāmaki, just off the Southern Motorway, and easy to locate and access from any direction. It's clearly marked roading system makes navigation within the park simple. Highbrook Crossing is the hub of Highbrook with eateries, serviced apartments, childcare, gym, coworking space, 90 minutes free parking, bus links and more.

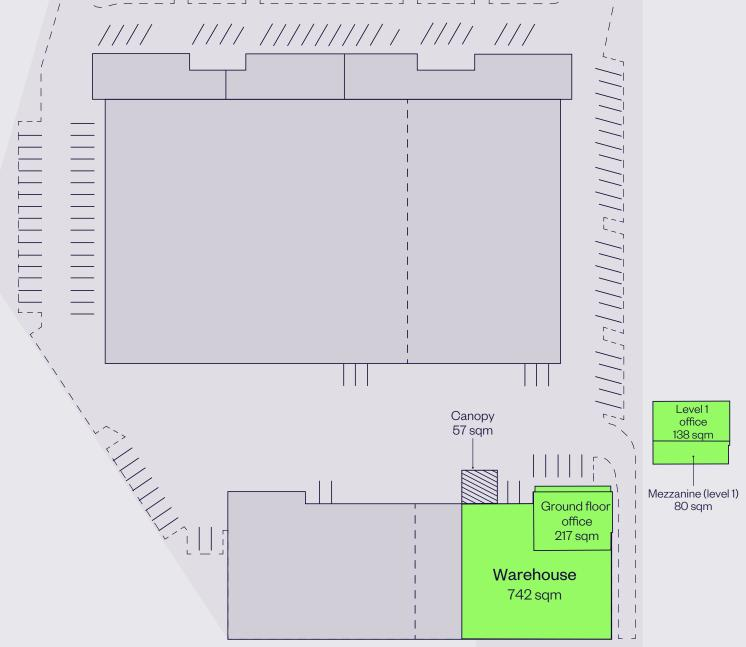
### SITE PLAN

Warehouse	742 sqm
Office	355 sqm
Canopy	57 sqm
Mezzanine	81 sqm
Car parks	12

#### Address

38E Highbrook Drive Highbrook Business Park Auckland





# PUBLIC TRANSPORT

\_

0 0

The convenient location is well serviced by bus and train.





#### Buses

There are several bus stops close to and from Highbrook Drive:


- + **031** Mangere Town Centre, Papatoetoe Hunters Corner, Otara, Botany.
- + **070** Ellerslie, Newmarket, Botany, Pakuranga, Panmure, City.
- **351** Botany, Highbrook, 
   Ōtāhuhu Town Centre, Ōtāhuhu Station. (Monday to Friday only)
- + **352** Panmure, Highbrook, East Tamaki, Manukau.
- + **353** Manukau, Preston Rd, Springs Rd, Harris Rd, Botany Town Centre.

#### Trains

The Eastern and Southern line trains are available at Ōtāhuhu train station, located 2 km away from Highbrook Business Park. Only a 30 minute ride on bus line **351.** 



Highbrook Crossing — a focal point for a growing community.



#### Banks & professional services

- + Kiwibank Business Banking
- + Wynyard Wood Lawyers & Notaries
- + RSM Accountants
- + Colliers
- + Barfoot & Thompson
- + Public Trust
- + Te Pūkenga EarnLearn
- + BSM Group Architects
- + BNZ Partners

- + BDO Auckland
- + Forsyth Barr Investment Advisors
- + Professional Building Consultants
- + Co\working Highbrook

- Accommodation
- + Quest Highbrook Serviced Apartments — providing 120 rooms

#### Recreation

- Gym:
- + Jetts 24-hour Fitness

#### Childcare

+ Active Explorers' Childcare

#### Highbrook Parklands:

Beautiful parklands with 8 km cycle, running, walking track and stunning coastal views over the Tāmaki River.



Highbrook Medical Hub provides doctors, pharmacy, clinical psychologists, dentists and physiotherapists.

They also have a mobile consult van with a clinical team that can come to your office and perform health checks with your team. Very handy for everyone at Highbrook to visit.

Located at 31 Highbrook Drive. Phone: 09 273 4876 to enrol.



5

Highbrook Crossing — a focal point for a growing community.



#### Cafés and restaurants

- + Subway
- + Hollywood Bakery Espresso
- + Kagura Sushi Donburi Bánh Mì
- + Namaste Indian Restaurant & Bar
- + Olea Café & Eatery
- + Tuck Shop

#### Convenience retail

- + Z Service Station
- + Smile Superette Lotto
- For parking
- + Highbrook Crossing has 90 minutes free parking pay by plate car parks and temporary short term parks
- + A multi-level car park providing 343 spaces



#### **EV Charging**

- + Two ChargeNet fast chargers are located in the 90min free car park on Tūhana Lane.
- + Between the 2 chargers there are 3x CCS and 1x CHAdeMO cables, so 4 EVs could charge at one time.
- + There is plenty of space for larger vans or small trucks too.

### HIGHBROOK WALKING & BIKING TRACKS

#### Highbrook North Shared Path Starts at 55 Waiouru Road.

and a

<u> </u>

0)

 $\bigcirc$ 

Tucked away behind Highbrook Business Park, you'll find a scenic gravel path that winds around the edge of the Tāmaki River.

Enjoy great views across to Maungarei (Mt Wellington) and Maungakiekie (One Tree Hill). There are plenty of spots (including seating areas) along the way to catch your breath and admire the view. The path is generally even and flat, with a couple of dips in the path where cyclists may need to dismount.

#### Highbrook South Shared Path Starts at 12 Pukekiwiriki Place

A peaceful walk or ride south of Highbrook Business Park, perfect for a spot of lunchtime exercise if you work nearby. There are a few slight hills, but it's still easily manageable on foot or bike.

Leave city life behind as you walk or cycle through wide open spaces, and discover great views of the upper Tāmaki River and Ōtara Lake.

Extend your ride or walk by joining up with the Highbrook Path on the other side of Highbrook Drive.

#### **Highbrook loop**

Start anywhere on the loop or start and finish at the cafés at Highbrook Crossing, 60 Highbrook Drive.

Meet at Highbrook Crossing **cafés** and park at the public parking. 8 km of the loop path is on the parklands and 2 km along the street footpaths. You'll enjoy the best of what Highbrook Parklands has to offer.





### 







#### **ENQUIRE NOW**

Robyn Barfoot Portfolio Manager M.021 428 446 Robyn.Barfoot@goodman.com

Thomas Papesch Senior Property Manager

M.0210334267 Thomas.Papesch@goodman.com

Goodman Property Level 2, KPMG Centre 18 Viaduct Harbour Avenue Auckland 1010 PO Box 90940 Victoria Street West, Auckland T. 0800 375 6060

VIEW THIS PROPERTY ONLINE



Ngā mihi

This document has been prepared by Goodman Property Services (NZ) Limited for general information purposes only. Whilst every care has been taken in relation to its accuracy, no warranty of accuracy is given or implied. You should obtain your own independent advice before making any decisions about the information referred to in this document. Images contained in this document have been used to enable the customer to visualise the property and surrounding amenities only, and are not intended to definitively represent the final product. All values are expressed in New Zealand currency unless otherwise stated. 2025.

